
# Directions to UCC Cemetery, St. Mary's Cemetery Curraghkippane.



#### From East Cork/Waterford:

- Proceed west on the N25 from the Jack Lynch Tunnel to Sarsfield Road roundabout.
- Take the third exit towards Wilton.
- At the next roundabout, take the second exit.
- Proceed along Wilton Road to Victoria Cross, through the lights by the UCC Crow's Nest student accommodation and towards Western Road using the left traffic lane.
- At the traffic lights by the SMA church turn left, to Wellington Bridge, and left again onto the Lee Road.
- Follow this road for approx. 4km and turn right up the hill at the junction signposted for Kerry Pike.
- The cemetery is on the right, 1km from this junction.
- The college burial plot is on the bottom left hand corner of the older cemetery

Caution - this part of the route is narrow in places.

### From West Cork/Kerry:

- Proceed east on the N25 to Sarsfield Road roundabout.
- Take the first exit towards Wilton.
- Take the third exit towards Wilton.
- At the next roundabout, take the second exit.
- Proceed along Wilton Road to Victoria Cross, through the lights by the UCC Crow's Nest student accommodation and towards Western Road using the left traffic lane.
- At the traffic lights by the SMA church turn left, to Wellington Bridge, and left again onto the Lee Road.
- Follow this road for approx. 4km and turn right up the hill at the junction signposted for Kerry Pike.
- The cemetery is on the right, 1km from this junction.
- The college burial plot is on the bottom left hand corner of the older cemetery

Caution - this part of the route is narrow in places.

#### From North Cork/Limerick:

- Proceed south on the N20 and take the exit for Blarney.
- At the small roundabout, continue onto the R617 toward Blarney.
- At the junction turn left and continue past the outskirts of the town, along the Blarney Road into Cork.
- By the Church of the Most Precious Blood, turn right at the junction.
- Follow this road for approx. 1.5km before turning left at the signpost.
- The cemetery is on the left, 150m from this junction.

Caution - this part of the route is narrow in places.

## From Cork city centre:

#### Route 1

- From the north side of the river Lee proceed west along the quays on the north bank of the River Lee toward Sunday's Well.
- Continue westward onto the Lee Road. Follow this road for approx. 4km
- Turn right up the hill at the junction signposted for Kerry Pike.
- The cemetery is on the right, 1km from this junction.
- The college burial plot is on the bottom left hand corner of the older cemetery

Caution - this part of the route is narrow in places.

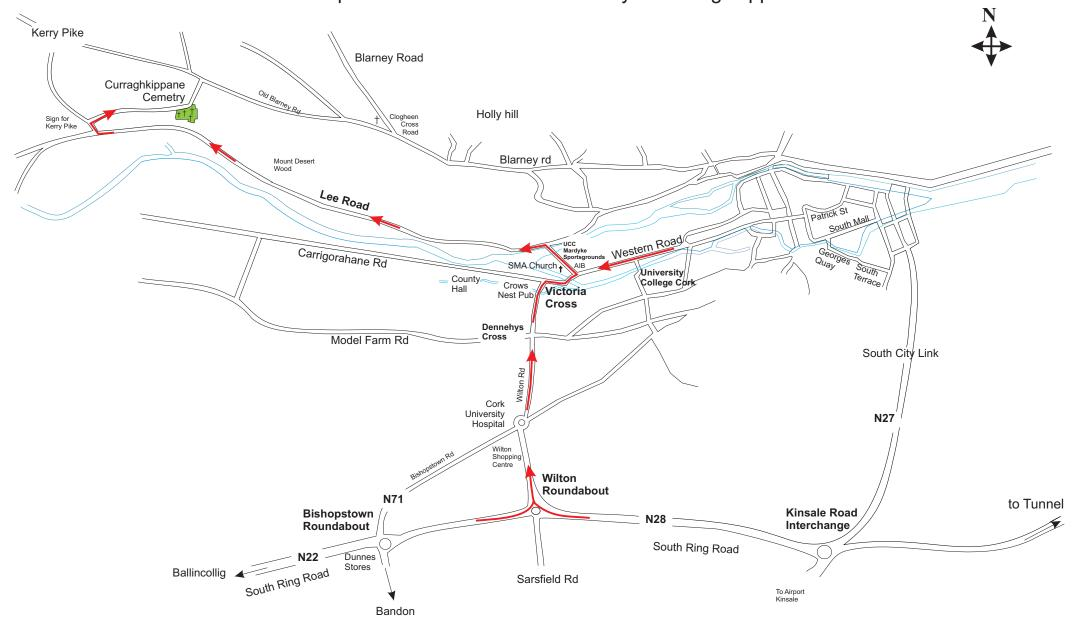
## From Cork city centre:

#### Route 2

- From Patrick Street proceed south onto Grand Parade, at the first junction turn right onto Washington Street.
- Proceed for approx 3 km along Western Road, passing Jury's Hotel and University College Cork on your left.
- At the traffic lights by the AIB Bank and SMA Church turn right towards Sunday's Well and just over the bridge take the next left onto Lee road.
- Follow this road for approximately 4 km, turn right up hill at the junction signposted for Kerry Pike.
- The college cemetery is on the right about 1Km from this junction.
- The college burial plot is on the bottom left hand corner of the older cemetery

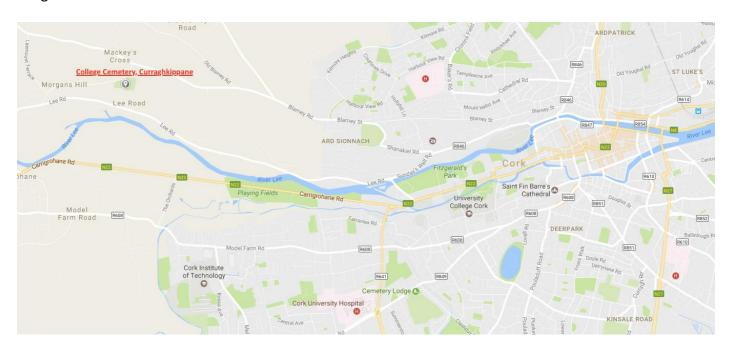
Caution - this part of the route is narrow in places.

# Map of directions to UCC Cemetery at Curraghkippane



# University College Cork Burial Site, St Mary's Curraghkippane.

Latitude: **51°54'16.2"** Longitude: **-8°32'49.2"** 





From 2016, we extended into the new cemetery and recent burials are in the bottom right corner of the new section. The old College plot is in the bottom left area of the old cemetery.